How to Download Geospatial Data

The Kentucky Geography Network

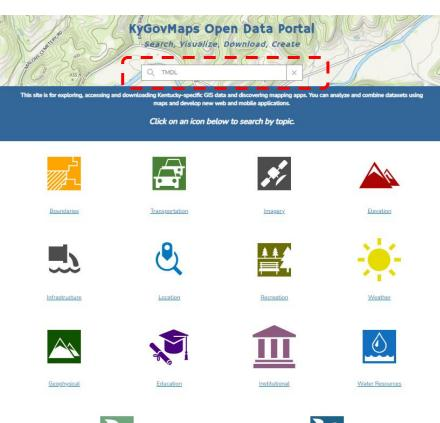
The <u>Kentucky Geography Network</u> is the Geospatial Data Clearinghouse for the Commonwealth of Kentucky. In addition to downloading data through the <u>KyGovMaps Open Data Portal</u>, you can also explore <u>KyFromAbove - Kentucky's Aerial Photography & Elevation Data Program</u>, or <u>Kentucky Story Maps</u>.

Downloading Kentucky TMDL Data

1. Select the KyGovMaps Open Data Portal.



2. Type "TMDL" into the search bar or browse through the icons for additional information. The TMDL data can be found within the "Environment" icon.

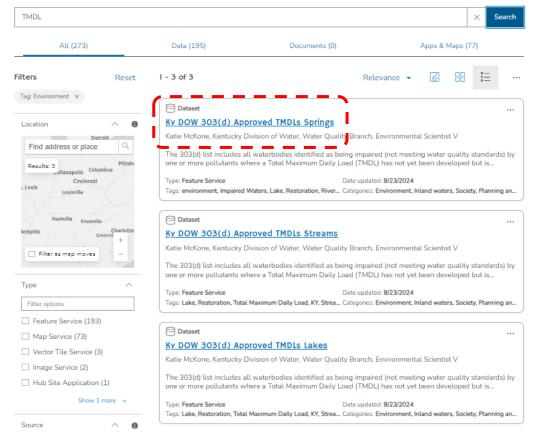




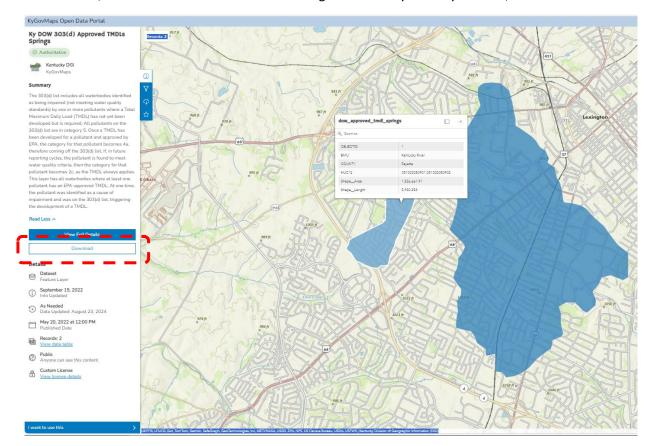


Biota

3. There are three Kentucky TMDL datasets, one each for Springs, Streams, and Lakes. Select the name of the layer that you are interested in.



4. This opens a viewer where you can learn more about the layer, view the data, select elements of the layer for identification, and view attributes. After confirming this is the layer that you want, select "Download".



5. A list of download options will appear for you to choose from.

