

Kentucky Division of Water 130 Eagle Nest Drive Paducah, KY 42003 Phone: 270-898-8468 Website: http://water.ky.gov/waterquality/ Pages/TMDLHealthReports.aspx

# Claylick Creek Watershed

Department for Environmental Protection - Division of Water

In the 1960s government officials started to realize how polluted streams, rivers and lakes of the U.S. had become. In 1972, Congress passed laws, known as The Clean Water Act (CWA), to protect surface water. The goal of the CWA is for all waters in the U.S. to be safe for swimming, fishing and drinking (called **uses**).

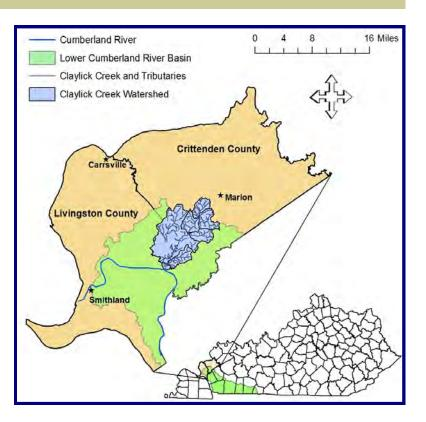
We rely on local water sources for water to drink. We pay water treatment plants to withdraw and treat water with chemicals or other processes to make it safe for drinking. The dirtier the water, the more expensive it is to clean the water, which makes drinking water more expensive. The cleanliness of water is also referred to as **water quality**.

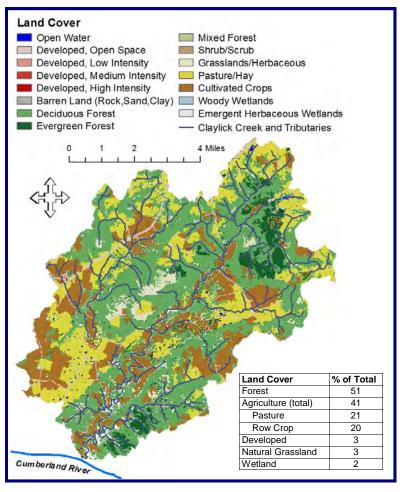
We all affect water quality because we all live in a watershed. A watershed is an area of land where runoff flows to a common stream. When streams come together, the two streams' watersheds combine to make a larger watershed. The **Claylick Creek** Watershed (see map on right, top) is a small watershed within a much larger watershed called the Lower Cumberland River Basin.

There are two types of pollution that can affect a watershed: **point sources** and **nonpoint sources.** Point sources are any distinct points from which pollutants are or may be discharged. Examples include any pipe, ditch, channel, tunnel, well or concentrated animal feeding operation. Nonpoint sources are pollutants originating from the land surface that have no well-defined source. The pollutants are generally carried off the land by storm water.

Land cover is the best way to understand how humans may potentially pollute the watershed in which they live. Cities and towns tend to have more point sources due to the number of facilities required to clean the water used in households and businesses. They may also have more nonpoint sources due to impervious surfaces such as roads, parking lots and sidewalks. Rural areas tend to have more nonpoint source pollution associated with agriculture. Animal waste, fertilizers, pesticides and loose soil, which is exposed when trees are cut down, may enter the stream during rain events.

The map on the bottom of this page shows the land cover for the Claylick Creek Watershed. Much of the watershed is green, demonstrating that the major land cover is forest. However, yellow and brown also dominate the land cover map, demonstrating that agriculture is a major feature of the landscape.





#### **The Clean Water Act, Impaired Waters and TMDLs**

The Clean Water Act (CWA) requires states to submit a report to Congress, called the **305 (b) list**, which reports the water quality of streams, rivers and lakes within the state that have been assessed. To prepare this report, the Kentucky Division of Water (DOW) identifies the **designated uses** of a waterbody and then assesses the waterbody to see if the water is clean enough to meet these uses. If the stream is not clean enough to meet its uses, the stream is found to be impaired.

Examples of designated uses include:

- Aquatic Habitat water quality promotes a healthy population of plants and animals that live in the water
- **Primary Contact Recreation** water is safe for human swimming

Another requirement of the CWA is the **303 (d) list of impaired waters**. This report lists all of the assessed waters from the 305 (b) list that partially support or do not support their uses and identifies the pollutant causing the impairment. **Pollutants** are measureable substances that contribute to pollution that makes the water harmful or unsuitable for a specific purpose; examples include chemicals or waste products.

Only impairments caused by a pollutant can be placed on the 303 (d) list since wa-

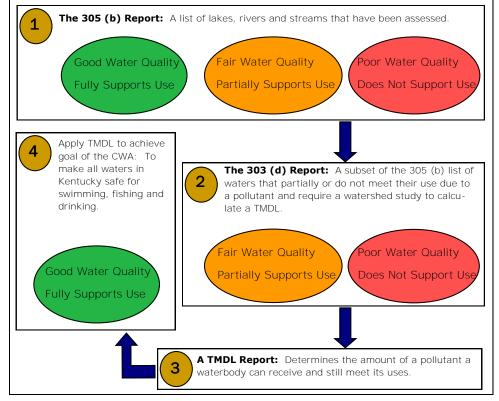
ters on the list require a **Total Maximum Daily Load** (TMDL). A TMDL calculation is the total amount of pollutant(s) a waterbody can receive and still meet its designated use(s). A TMDL can be thought of as **a watershed diet; the watershed's** intake of a pollutant must be reduced by a certain percentage in order for the watershed to be healthy once again.

Upon assessment, it was determined that river miles 1.9 to 4.8 and 14.8 to 15.7 of Claylick Creek **fully support** the Aquatic Habitat Use. They are shown in **green** on map 1. River miles 4.8 to 10.7 **do not support** the Aquatic Habitat Use and are therefore highlighted **red** on map 1. River miles 10.7 to 13.9 **partially support** the Aquatic Habitat Use and are therefore highlighted **orange**. Also, river miles 1.9 to 10.7 of Claylick Creek do **not support** the Primary Contact Recreation (PCR) Use. A TMDL was approved for river miles 1.9 to 4.8 for the PCR use impairment in 2009 (see map 2).

Since Claylick Creek does not support some of its designated uses, and the cause of the impairment was identified as a pollutant, it is on the 303 (d) list of impaired waters and requires a TMDL for those stream segments without one.

For a stream to be listed as impaired for Primary Contact Recreation, *E. coli* concentrations exceeded the level considered safe for swimming at least 20 percent of the time when the assessment was completed. Elevated *E. coli* concentrations indicate an increased risk of gastrointestinal illness if the water is swallowed or infection if contact is made with an open sore or wound.

To be impaired for Aquatic Habitat, the fish and aquatic bug populations have reduced numbers or types due to a lack of habitat, which provides refuge, and/or pollutants present in the water, such as nutrients or sediment, that negatively impact their ability to breath, feed or reproduce.



## **Claylick Creek Watershed Study**

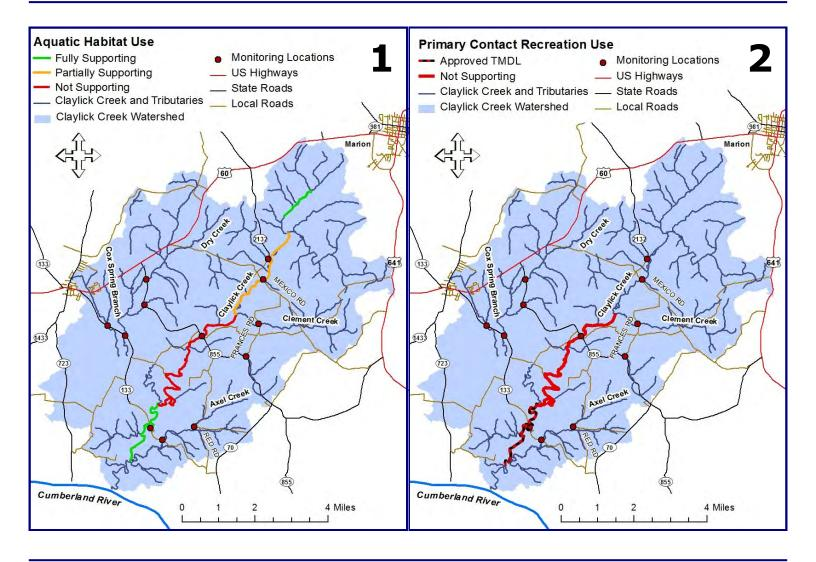
In order to calculate a TMDL, a watershed study must first be completed to collect the necessary data. Claylick Creek will be studied from August 2012 through October 2014 by the Kentucky DOW, TMDL Section. A TMDL report for Claylick Creek Watershed will be written as a result of the twoyear study, which will be made available to the public with the goal of improving water quality.

DOW biologists will sample 12 sites throughout the Claylick Creek Watershed once a month from November through April and two to five times a month from May through October at the locations shown in the maps below.

Even though only certain segments of Claylick Creek are listed as impaired for Aquatic Habitat, which relates to nutrient and sediment concentrations, and other segments for Primary Contact Recreation, which relates to *E. coli* levels, many parameters will be measured at each site. This will allow the biologists to better understand the current state of the entire Claylick Creek Watershed. At each site the following will be measured or collected:

- Dissolved oxygen
- Specific conductivity
- Nutrients
- E. coli
- Total suspended solids
- Bugs
- Algae
- Habitat

These terms are defined on the next page.



Each measurement made or sample collected is considered a sign of Water Quality or a sign of **Biological Health**. These signs demonstrate how pollution entering the stream impacts the overall health of the Claylick Creek Watershed. Below, each sign of watershed health that DOW biologists will measure or collect is defined.

## Signs of Water Quality



Dissolved Oxygen: Concentration of oxygen dissolved in water and readily available to fish and other aquatic organisms.



Specific Conductivity: A measure of the ability of water to conduct an electrical current, which is

used for estimating the total dissolved solids content of water. Low specific conductivity is desired, and increasing specific conductivity negatively impacts fish and aquatic bugs.



#### **Nitrogen and Phosphorus** (Nutrients): Although natural

sources of nutrients exist, major sources of nutrient pollution are typically caused by human activities and include municipal sewage-treatment plants, industrial outflows, commercial fertilizers and farm animal waste.



**E. Coli:** A type of bacteria that lives in the intestinal tract of humans and other warm-blooded

animals.



#### **Total Suspended Solids (TSS):**

A cloudy condition in water due to suspended silt or organic matter. As turbidity increases, fish and

aquatic bugs experience stress and altered behavior.



**Signs of Biological Health** 

**Total Habitat**: Stream habitat is assessed by scoring 10 habitat signs, which are both living and nonliving parts of the surroundings that support an organism, population or community.



Aquatic Macroinvertebrates (bugs): An animal without a backbone, large enough to be seen with the naked eye. They are often the immature forms of insects that live on land as adults and are an important food source for fish. Different species prefer different habitats, and some are more tolerant of pollution than others.



**Riparian Zone**: A component of total habitat that is defined by the land adjacent to a stream that has distinct soil types and plant communities, which aid in absorbing water and shading the stream. An ideal riparian zone is at least 18 yards wide on each side of the stream.



Available Cover: A component of total habitat, which looks at the quantity and variety of structures in the creek that provide fish and bugs a place to hide, feed, reproduce and raise young. Examples include cobble and boulders, fallen trees, logs, branches, root mats, undercut banks and aquatic vegetation.

Algae (singular form is alga): A simple, rootless plant that is an important source of food and produces oxygen via photosynthesis. However, when excess nutrients enter the stream and there is enough sunlight due to a lack of trees, algae can bloom. During a bloom, algae can lower the dissolved oxygen as they die and decay, which negatively affects bugs and fish.

#### What can you expect?

- Over the next two years, DOW biologists will begin collecting water and biological samples in the watershed every month. If you see them, feel free to ask guestions about their work.
- Within the next three years, DOW will dislick Creek Watershed to share results of the study and explain ways the community can help improve water quality.
- Within the next five years, DOW will write a TMDL for the Claylick Creek Watershed and

release it for public comment before submitting it to the U.S. Environmental Protection Agency for approval. The TMDL will outline which pollutants need to be reduced and by how much for the watershed to meet its designated uses.

- tribute an informal "health report" of the Clay- Within the decade, TMDL implementation and community efforts will help improve water quality and biological health of the Claylick Creek Watershed.
  - To stay informed, LIKE 'Kentucky Watershed Health Reports' on Facebook.

