Looking Ahead to a Kentucky Water Resources Plan

Water Resources Board

October 31, 2016

Department for Environmental Protection Energy and Environment Cabinet



To Protect and Enhance Kentucky's Environment





https://www.kyfb.com/federation/water/resources/




"A GOAL WITHOUT A PLAN IS A WISH"

Anonymous Radio Personality







The AWP brings data, science, and public input together to define water demands, water supplies, issues and potential solutions to meet our future needs.

> States' plans are unique but share common features that are the foundation for water planning.



The Georgia Comprehensive State-wide Water Management Plan (State Water Plan) was adopted by the General Assembly in 2008. The State Water Plan provides for <u>Resource Assessments</u>, <u>Forecasting</u>, and <u>Regional Water Planning</u>.



CORE ELEMENTS OF A WATER PLAN PROCESS

WATER AVAILABILITY

DEMAND FORECASTING

GAP ANALYSIS

TECHNICAL RESULTS AND FINDINGS

ISSUES AND POLICY RECOMMENDATIONS

PLAN IMPLEMENTATION

**STAKEHOLDER-DRIVEN

****REGIONAL PERSPECTIVES AND PRIORITIES**

****INCREMENTAL DEVELOPMENT**

Water Supply and Infrastructure

Water Quality

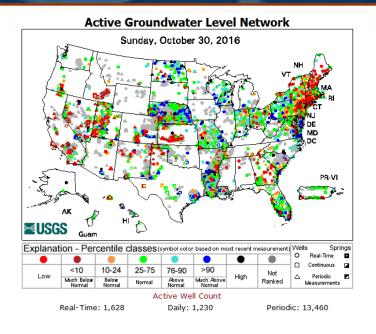
Watershed Management

Wastewater Infrastructure

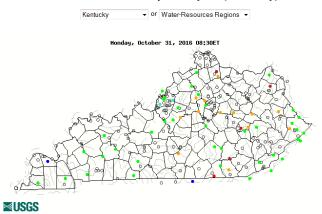
Drinking Water Action Plans AG Water Quality Plans Source Water Protection Plans Drought Response Plan



TECHNICAL DATA AND STUDIES



Map of real-time streamflow compared to historical streamflow for the day of the year (Kentucky)



I. WATER AVAILABILITY

Regional Water Inventories

Annual and Seasonal "Surplus/Deficit"


- Existing withdrawal demand
- Instream Flow demands







TECHNICAL DATA AND STUDIES



II. DEMAND FORECASTING

Population-driven Demands

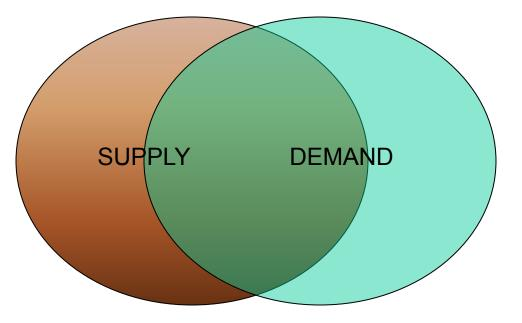
Agricultural Demands

Energy Sector Demands

Industrial Demands



TECHNICAL DATA AND STUDIES



GAP ANALYSIS

Where does available supply not meet <u>current</u> demand?

Where will available supply not meet <u>future</u> demand?

Why does the GAP exist?

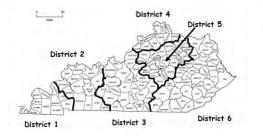
What are potential solutions?

"HOT SPOT" ANALYSIS

Which GAPS are most critical?



PLAN DEVELOPMENT







REGIONAL FOCUS

STAKEHOLDER DRIVEN





What issues are seen as priorities at the local/regional level?

What needs to be in the plan?

**Inform the development of a statewide water resources plan.



PLAN DEVELOPMENT AND IMPLEMENTATION

TECHNICAL RESULTS AND FINDINGS REGIONAL ISSUES AND PRIORITIES



STATEWIDE PRIORITIZATION OF ISSUES

POLICY/PROJECT RECOMMENDATIONS

PLAN DEVELOPMENT AND FEEDBACK

PLAN IMPLEMENTATION



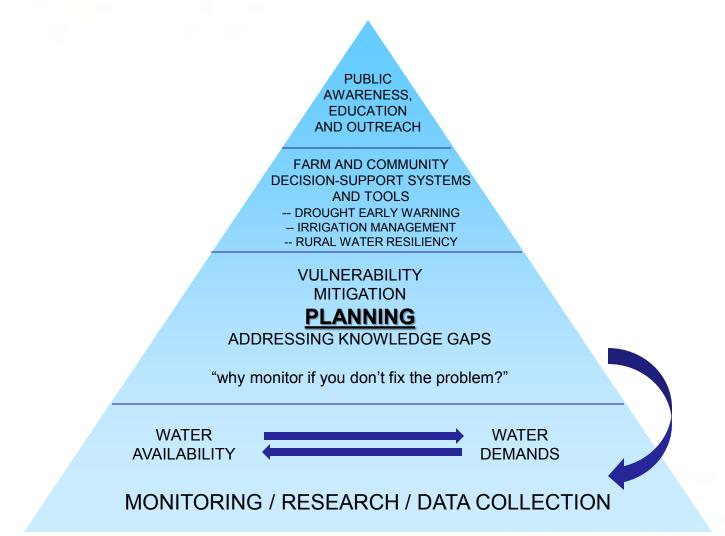
PLAN DEVELOPMENT AND IMPLEMENTATION

Appoint two working committees

- Technical Data Committee
- Plan Development Roadmap Committee



Water Resources Development What do we need to know?





Applicant: Kentucky Climate Center, WKU

- WKU-1: The Kentucky Mesonet Station Acquisition and Installation
- WKU-2: Kentucky Mesonet Soil Monitoring
- WKU-3: Kentucky Mesonet Precipitation Monitoring
- WKU-4: Summaries, Forecasts and Outlooks



Applicant: US Geological Survey

- USGS-1: Agricultural and Drought Data Management and Integration Application
- **USGS-2:** Streamflow Gaging Stations in Critical Areas with Existing Data Gaps
- **USGS-3:** Water Quality Monitoring Stations to Better Quantify Nutrient Loading



Applicant: Kentucky Geological Survey

KGS-1: Kentucky Groundwater Observation Network

KGS-2: A Groundwater Withdrawal Assessment Tool for the Jackson Purchase Region



Applicant: Dr. Steve Higgins/University of Kentucky

UK-1: Stormwater Management, Water Harvesting and the LEAF Program

